
4.1.3 Details of classrooms and seminar halls with ICT-enabled facilities such as smart boards, LMS, etc.



Latitude

16.48754448°

Local 10:28:53 AM

GMT 04:58:53 AM

Longitude

80.6939764°

Altitude -32.86 meters

Monday, 10-04-2021




Latitude

16.4875568°

Local 10:28:35 AM GMT 04:58:35 AM Longitude

80.6939788°

Altitude -50.5 meters Monday, 10-04-2021



Latitude

16.48747159°

Local 10:28:10 AM

GMT 04:58:10 AM

Longitude

80.69399385°

Altitude -25.99 meters Monday, 10-04-2021



Latitude

16.48713271°


Local 10:07:53 AM

GMT 04:37:53 AM

Longitude

80.6938349°

Altitude -69.07 meters Monday, 10-04-2021



Latitude 16.48713432°

Local 10:08:12 AM GMT 04:38:12 AM Longitude 80.69384°

Altitude -70.12 meters Monday, 10-04-2021




Latitude

16.48706434°

Local 10:14:35 AM GMT 04:44:35 AM Longitude

80.6934232°

Altitude -72.31 meters Monday, 10-04-2021



Latitude 16.48706728°

Local 10:14:43 AM GMT 04:44:43 AM Longitude 80.69341773°

Altitude -71.25 meters Monday, 10-04-2021



Latitude

16.48705845°

Local 10:14:07 AM

GMT 04:44:07 AM

Longitude

80.69345752°

Altitude -73.05 meters Monday, 10-04-2021



Latitude

16.4875752°

Local 10:29:43 AM

GMT 04:59:43 AM

Longitude

80.69402859°

Altitude -44.09 meters Monday, 10-04-2021